


City of Keego Harbor

Composite Master Plan Statistics

Single Family by Lot Size	Area (ac.)	Area (%)
10 acres or greater		
5 to 9.9 acres		
2.5 to 4.9 acres		
1 to 2.4 acres		
14,000 to 43,559 sq. ft.		
8,000 to 13,999 sq. ft.		
Less than 8,000 sq. ft.	150.8	100.0%
Single Family Sub-total	150.8	100.0%

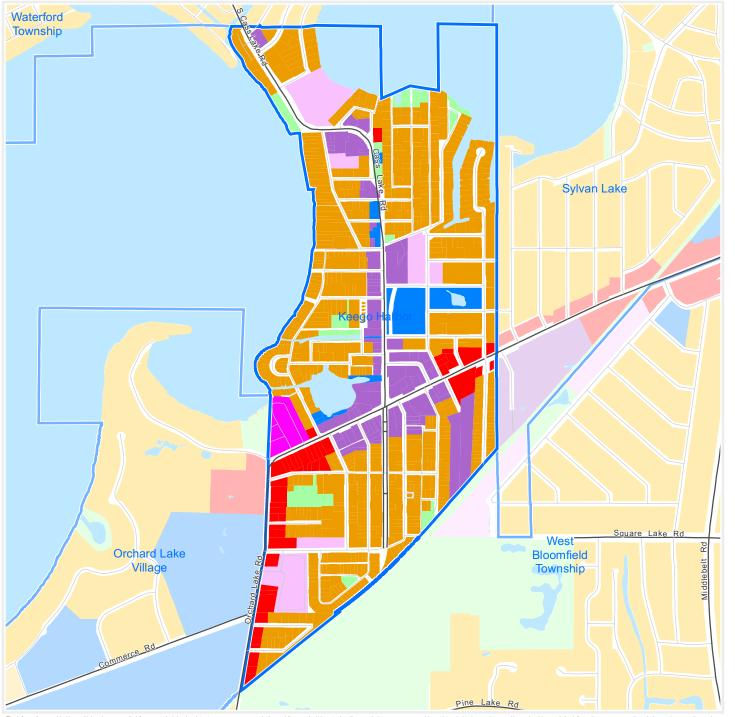
Land Use	Area (ac.)	Area (%)
Single Family Residential	150.8	43.0%
Multiple Family	19.2	5.5%
Mobile Home Park	5.1	1.5%
Commercial/Office	16.9	4.8%
Industrial		
Public/Institutional	10.2	2.9%
Recreation/Conservation	9.9	2.8%
Mixed Use	34.3	9.8%
Reclamation Plan		
Water	38.9	11.1%
Railroad Right-of-Way		
Road Right-of-Way	65.5	18.7%
Total	350.8	100.0%




For more information, maps, or questions about this data, please contact Oakland County Economic Development at (248) 858-0720.

These statistics represent a generalized future land use based on each community's master plan. Right-of-way and water figures are based on existing conditions.







Composite Master Plan

City of Keego Harbor



The information provided herewith has been compiled from recorded deeds, plats, tax maps, surveys and other public records. It is not a legally recorded map or survey and is not intended to be used asone. Users should consult the information sources mentioned above when questions arise.