


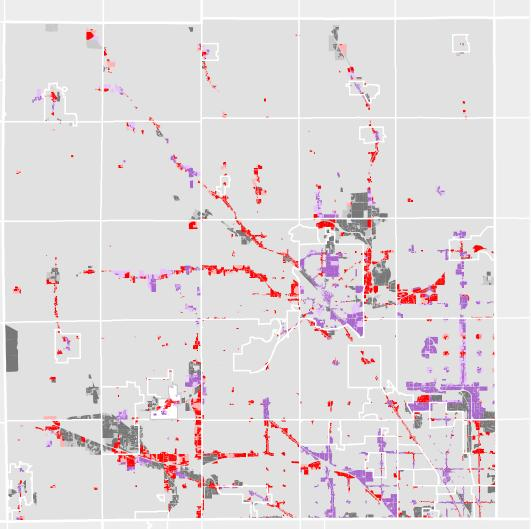
Planned Commercial/Office and Industrial Areas City of Walled Lake

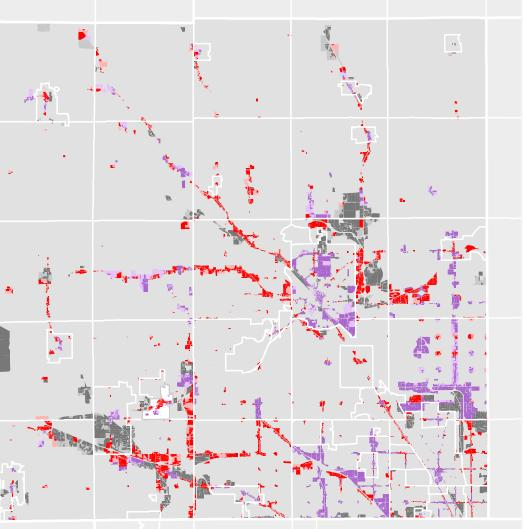
This map is intended to provide an overview of areas planned for commercial/office, industrial, and mixed use by Oakland County communities. It shows areas currently developed or in a committed land use with darker colors. Areas that are undeveloped or currently in a less intense use than what is planned for are shown with lighter colors and are labeled with an estimate of the number of buildable acres. Maps for each community are als o available.



- 1. The information on this map reflects a generalized future land use based on each community's master plan.

- There may be undeveloped parcels currently zoned for commercial/office not represented on this map because they are planned for a different use. For the purpose of this map, undeveloped parcels are those that are currently vacant or in an agricultural, extractive, or single family residential land use. These parcels are not necessarily available for purchase or development.
- The information on this map is parcel-based. Undeveloped portions of improve not shown on this map. Parcels that have multiple planned uses are split and sho on this map.
- The buildable acres shown for each parcel is an estimate by subtracting areas covered by water or swampfumsrh from the total area. A field survey would be required to determine the actual buildable area of each parcel.





- This map does not indicate current zoning or the intensity of land use permitted by the zoning ordinance. The current zoning may be different from the planned future land use. rcial/office or industrial that are
 - oved parcels are



Planning, Zoning, & Land Use

Executive Office Building 2100 Pontiac Lake Road, Bldg. 41W Waterford, MI 48328-0412 248.858.0720

www.oakgov.com/community/community-development

The information provided herewith has been compiled from recorded deeds, plats, tax maps, surveys and other public records. It is not a legally recorded map or survey and is not intended to be used as one. Users should consult the information sources mentioned above when questions arise.

Community			
Summary	Comm./Office	Industrial	Mixed Use ²
Total Planned ¹	179 ac.	13 ac.	142 ac.
Developed	154 ac.	8 ac.	95 ac.
Undev. and buildable ^{5,7}	25 ac.	5 ac.	47 ac.