### AGENDA

### **Randolph Street Intercounty Drain Drainage Board**

Wayne and Oakland Counties

### June 24, 2024 – 10:00 a.m. Northville City Hall 215 W. Main St. Northville, MI, and Microsoft Teams

1. Call meeting to order

<u>Board Members</u>: Michael Gregg, Chair, Michigan Department of Agriculture and Rural Development Elmeka Steele, Wayne County Drain Commissioner Jim Nash, Oakland County Water Resources Commissioner

- 2. Approval of the meeting agenda for June 24, 2024
- 3. Approval of Drainage District Board Meeting Minutes from December 18, 2023
- 4. Present Memorandum for the Grant Update regarding the Serenity Point and Riverbank Stabilization Project
- 5. Public Comment
- 6. Present trial balance
- 7. Other business
- 8. Adjourn

Board Meeting Minutes from December 18, 2023

#### Minutes of the Meeting of the Intercounty Drainage Board for the Randolph Street Drain

### December 18, 2023

Minutes of the regular meeting of the Drainage Board of the Randolph Street Drain Drainage District held at Northville City Hall, 215 W. Main Street, Northville, Michigan on the 18<sup>th</sup> day of December 2023 at 10:00 a.m. Eastern Standard Time and via Microsoft Teams.

Present:	Michael Gregg, Chairperson and Deputy for Dr. Tim Boring, Director of the
	Michigan Department of Agriculture and Rural Development and Jim Nash,
	Secretary and Oakland County Water Resources Commissioner.

- Absent: Elmeka Steele, Member and Wayne County Drain Commissioner.
- Also Present: Representing the office of the Oakland County Water Resources Commissioner: Geoffrey Wilson and Stephanie Lajdziak. Representing the City of Northville Public Works: Mike Domine and Wendy Longpre.
- 1. <u>Call meeting to order</u>. Chairperson Gregg called the meeting to order at 10:06 a.m.
- Agenda. Motion by Nash, supported by Gregg, to approve the December 18, 2023, agenda as presented.

Adopted:	YEAS - 2
-	NAYS - 0

### 3. <u>Minutes</u>.

Motion by Nash, supported by Gregg, to approve the minutes of the March 3, 2023, meeting.

Adopted:	YEAS - 2
	NAYS - 0

- 4. <u>Public Comment</u>. None.
- 5. Grant Transfer for the Serenity Point and Riverbank Stabilization Project
  - Geoff Wilson presented a memorandum detailing the background of the U.S. Environmental Protection Agency (EPA) community grant for \$700,000 intended to fund the maintenance of Serenity Point, which is located within the Drainage District. The Northville City Council adopted a resolution on December 4, 2023, which transfers the grant from the City of Northville to the Drainage District. It was noted that cost estimates would be provided to the communities as the project progresses and that if the cost of the project exceeds the grant amount, local funds would be utilized at that time. Mr. Wilson advised it would be

appropriate to accept the transfer of the grant in order to transfer the project to the Drainage District which would allow funds to be administered by the WRC.

Motion by Nash, supported by Gregg, to accept the EPA community grant transfer from the City of Northville to the Drainage District to allow for uninterrupted continuation of the Serenity Point and Riverbank Stabilization Project as presented.

Adopted: YEAS – 2 NAYS – 0

6. <u>Engineering Services for the Serenity Point and Riverbank Stabilization Project</u> Geoff Wilson provided a memorandum which lists the engineering firms that the WRC received proposals from for engineering services in respect to the Serenity Point and Riverbank Stabilization Project. It was recommended that the WRC award engineering services to Hubble, Roth, and Clark, Inc. (HRC), which received the highest score based upon cost estimate and related project experience.

Motion by Nash, supported by Gregg, to authorize HRC to proceed with engineering services as outline in the December 13, 2023, proposal, through its existing as-needed services contract with Oakland County, for an amount not-to-exceed \$105,000 as presented.

Adopted: YEAS – 2 NAYS – 0

7. <u>Trial Balance</u>.

Mr. Wilson presented the Trial Balance report dated February 15, 2023, indicating a cash balance of \$32,042.77.

Motion by Nash, supported by Gregg, to receive and file the updated Trial Balance as presented.

Adopted: YEAS - 2NAYS - 0

- 8. <u>Other Business.</u> None.
- 9. <u>Adjourn</u>.

Motion by Nash, supported by Gregg, to adjourn the December 18, 2023, meeting at 10:44 a.m.

Adopted: YEAS - 2NAYS - 0

Him has

Jim Nash, Secretary Randolph Street Intercounty Drain Drainage Board

### STATE OF MICHIGAN ) )SS. COUNTY OF OAKLAND )

I hereby certify that the foregoing is a true and complete copy of the minutes of the Randolph Street Intercounty Drain Drainage Board, at a meeting held on the 18<sup>th</sup> day of December 2023, and that the meeting was conducted and public notice was given in compliance with the Open Meetings Act being Act 267, Public Acts of Michigan, 1976, as may be amended from time to time and that the minutes were kept and will be or have been made available to the public as required by the Act.

IN WITNESS WHEREOF, I have hereunto affixed my official signature on this 18<sup>th</sup> day of December 2023.

yim ha

Jim Nash, Secretary Randolph Street Intercounty Drain Drainage Board

**Public Comment** 

Serenity Point and Riverbank Stabilization Project – Grant Project Update

### OAKLAND COUNTY WATER RESOURCES COMMISSIONER

# MEMORANDUM

TO: Michael Gregg, Chairperson, Randolph Street Intercounty Drain Drainage Board

FROM: Geoff S. Wilson, P.E. – Chief Engineer

SUBJECT: Randolph Street Drain Serenity Point and Riverbank Stabilization Project – Grant Project Update

DATE: June 24, 2024

In 2022, the City of Northville applied for a FY2023 Congressional Community Project Funding Grant for a proposed construction project to address maintenance concerns impacting the lower terminus of the Randolph Street Drain and Ford Field Park adjacent to the drain. The City was awarded a \$700,000 grant for FY 2023 (later modified to FY 2024) with a 20% match requirement. A resolution, adopted unanimously on December 4, 2023, by Northville's City Council, authorized the transfer of the grant to the Randolph Street Intercounty Drain Drainage District. To be eligible to receive the grant funding, the Drainage District is required to submit an application to the United States Environmental Protection Agency (EPA).

Hubbel, Roth & Clark, Inc. was hired by the Drainage District to provide design and construction engineering services for the Randolph Street Drain Serenity Point and Riverbank Stabilization Project. The project design, which is nearly complete, is intended to meet the following project goals:

- 1. Deter ongoing erosion of the outfall.
- 2. Stabilize the river embankment.
- 3. Secure the structural security of Hutton Street that abuts the head wall.
- 4. Reduce sediments from the outfall discharging into the Rouge River.
- 5. Improving the water quality of an "Area of Concern" flagged by the EPA impacting the Great Lakes.
- 6. Introduce new vegetation and natural riprap along the riparian edges, improving aquatic habitat and nesting areas and providing a more natural setting in the park area where the drain has greatly degraded.
- 7. Improve the scenic viewing point overlooking the historic Ford Mill Pond spillway.
- 8. Address a safety hazard and an eyesore and create a serene viewing point, benefiting the visitors who are attracted to this popular regional destination.

The construction plans are being reviewed for constructability; staging with the Ford Field Improvements project; and compliance with the City's right of way requirements. Meetings have been ongoing with the City and its Ford Field Park improvements project team to ensure efforts are not duplicated.

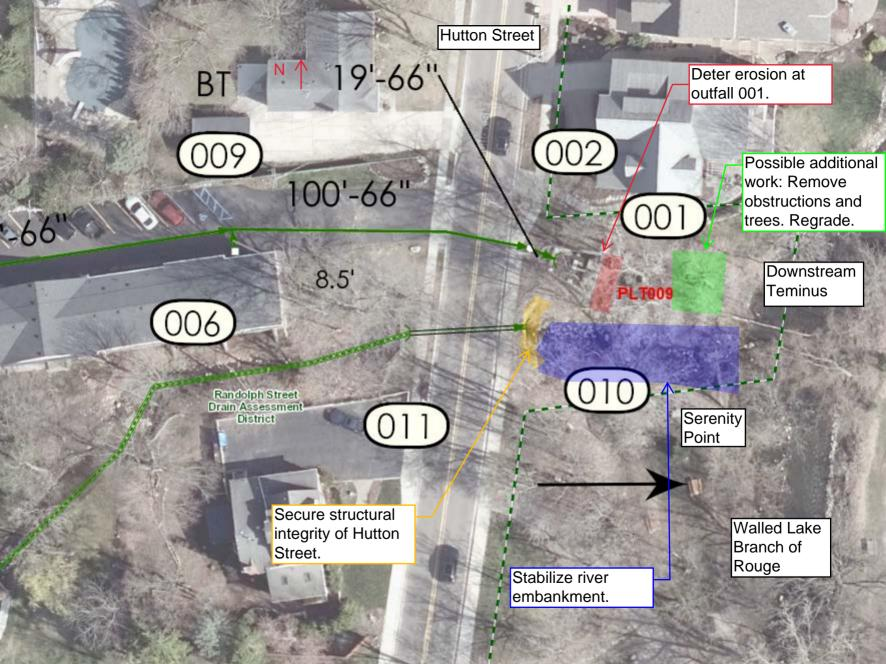
The project is estimated to cost \$1,068,342 and grant funds are capped at \$560,000. Accordingly, the Drainage District is responsible for \$508,342. Both the City of Novi and the City of Northville are anticipating a summer assessment by the Drainage District.

OAKLAND COUNTY WATER RESOURCES COMMISSIONER		
Page 1 of 2	Rev.: 11/05/08	

### **Recommended Action:**

- 1. Authorize Commissioner Jim Nash to complete and submit the grant application to the EPA and execute the Grant Award Agreement.
- 2. Authorize the WRC to advertise the project for bidding once project documents are compliant with construction standards and the EPA grant requirements.

OAKLAND COUNTY WATER RESOURCES COMMISSIONER		
Page 2 of 2 Rev.: 11/05/08		






Downstream terminus, looking upstream toward Hutton Street.



Enclosed portion outlet (001) downstream of Hutton Street.



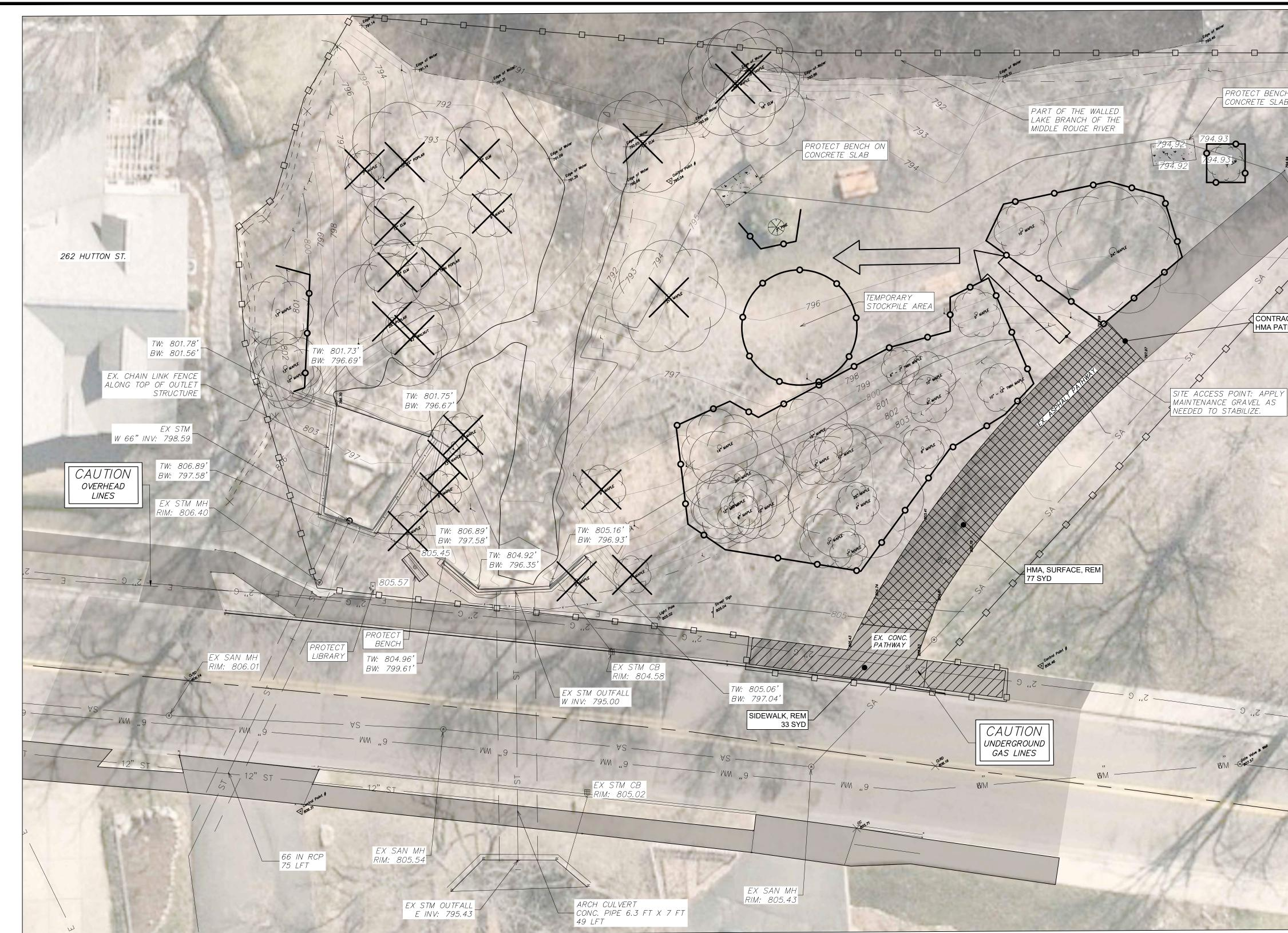
Hutton Street culvert over low flow channel.



Hutton Street culvert over low flow channel.



Outlet of enclosed portion (001). Looking downstream with Ford Field in the background.



NOTES:

1. THE CONTRACTOR SHALL PROTECT THE FOLLOWING EXISTING SITE FEATURES THROUGHOUT CONSTRUCTION:

1.a. BENCHES 1.b. SLABS 1.c. LIBRARIES

2. ANY DAMAGE SUSTAINED BY ROADS AND CURBS NOT MARKED FOR REMOVAL SHALL BE RESTORED BY THE CONTRACTOR AT NO ADDITIONAL COST TO THE OWNER.

3. SITE CLEARING SHALL ONLY OCCUR WITHIN THE DESIGNATED AREA OF DISTURBANCE. IF EXISTING LANDSCAPES OUTSIDE OF THE PROJECT SITE IS DAMAGED IT SHALL BE RESTORED TO ORIGINAL CONDITIONS BY THE CONTRACTOR AT NO ADDITIONAL COST TO THE OWNER.

REMOVAL QUANTITIES			
NO.	DESCRIPTION	QTY	UNIT
1	CLEARING	1	LSUM
2	TREE AND STUMP REMOVAL, 6"-18"	19	EA
3	TREE AND STUMP REMOVAL, 19"-36"	4	EA
4	HMA, SURFACE, REM	77	SYD
5	SIDEWALK, REM	33	SYD
6	FENCE, PROTECTIVE	470	FT



XXX			OAKLAND COUNTY WATER RESOURCES COMMISSIONER
	Benet work Environ -	N	WAYNE COUNTY DRAIN COMMISSIONER
H ON B		0 5 10 20 1" = 10'	MICHIGAN DEPARTMENT OF AGRICULTURE AND RURAL DEVELOPMENT
NAL .	~ /		CITY OF NOVI
			CITY OF NORTHVILLE
Solution of the second			
			HUBBELL, ROTH & CLARK, INC CONSULTING ENGINEERS SINCE 1915 555 HULET DRIVE P.O. BOX 824 BLOOMFIELD HILLS, MICH. 48303 - 0824
ACTOR TO COORDINATE LIMITS OF TH REMOVAL IN THE FIELD			PHONE: (248) 454-6300     FAX (1st. Floor): (248) 454-6312     FAX (2nd. Floor): (248) 454-6359     WEB SITE: www.hrcengr.com
	and the		
	and the second second		
19			
	a state		
Sec. St.	705 10 10 141		
	The Art I		
	Carl.		
John	E HALL		6/7/2024 OWNER REVIEW
SPIN AND	A starter		1/23/2024 OWNER REVIEW   DATE ADDITIONS AND/OR REVISIONS
	at the stand		DESIGNED RJK DRAWN NTM
and beilt	and the Mark		CHECKED JVB APPROVED JFB
5,, C	A CONTRACTOR OF THE OWNER		
A State	5,, C		
WM "9	WM "9		
A			NOR HIVILLE 3
MH 5			PROJECT
MM			
			POR ARD
			HIN Y
LEGENI MITS OF DISTURBANCE	, 		DRIVE
PROTECTIVE FENCE			
TREE REMOVAL	X		RANDOLPH DRAIN
NC. SIDEWALK REMOVAL			SERENITY POINT RIVER BANK
			PROJECT
			EXISTING CONDITIONS AND DEMOLITION PLAN
NOTICE: ALL EXISTING UTILITIES SHOWN ON		CALL MISS DIG 72 HOURS	
HAVE BEEN TAKEN FROM VISUAL O		(3 WORKING DAYS)	HRC JOB NO. SCALE

HAVE BEEN TAKEN FROM VISUAL OBSERVATION AND RECORD MAPPING WHERE AVAILABLE. NO GUARANTEE IS MADE, OR SHOULD BE ASSUMED, AS TO THE COMPLETENESS OR ACCURACY OF THE UTILITIES SHOWN ON THIS DRAWING. PARTIES UTILIZING THIS INFORMATION SHALL FIELD VERIFY



BEFORE YOU DIG 1-800-482-7171 or **811** (TOLL FREE)

June 2024  ${\mathbb C}$  2023 Hubbell, Roth & Clark, Inc. All Rights Reserved

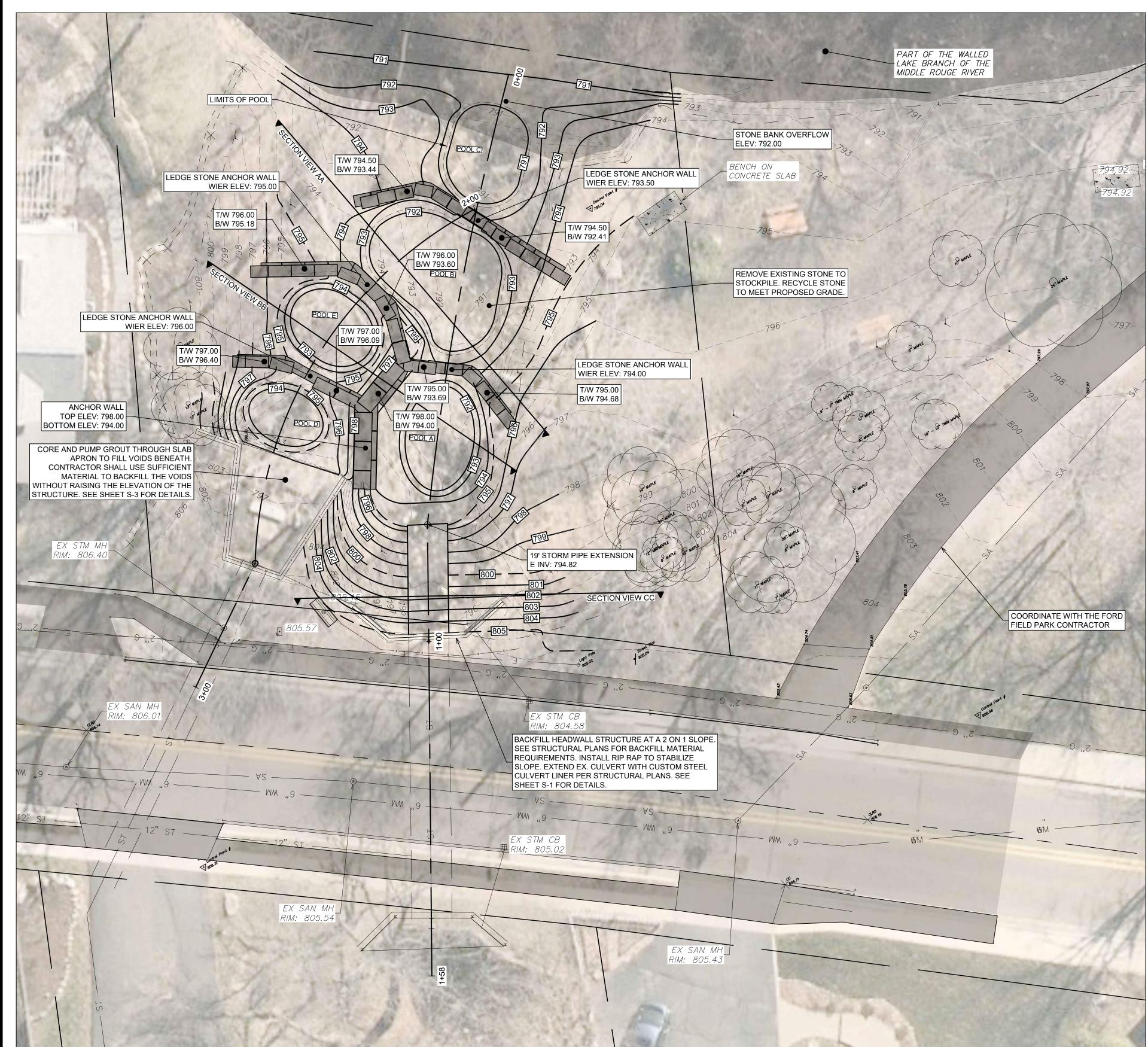
1" = 10'

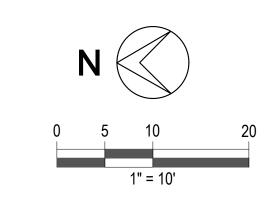
NO. C-5

20230950

DATE



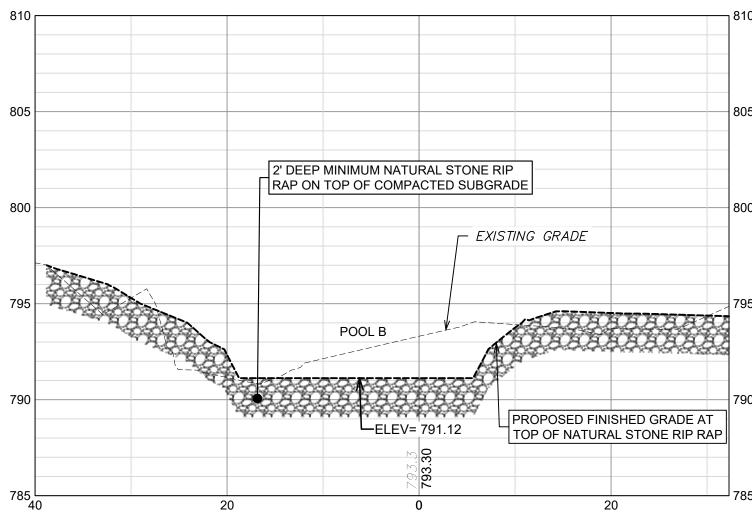




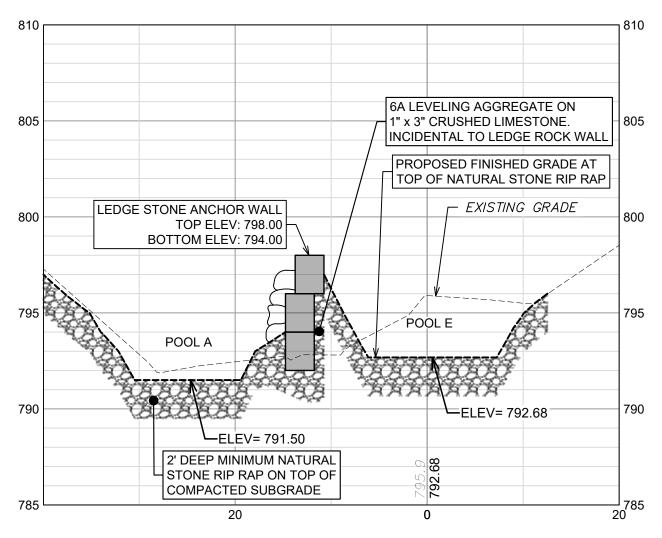
### NOTES:

- 1. LEDGE STONE ANCHOR WALLS TO BE BURIED A MINIMUM OF 2 FT BELOW PROPOSED GRADE.
- 2. ANCHOR WALLS SHOWN ON THIS SHEET ARE REPRESENTATIVE ONLY. REFER TO SHEET C-3 FOR CONSTRUCTION DETAILS.
- 3. WHERE EXISTING STONE IS INADEQUATE TO MEET PROPOSED GRADE, SUPPLEMENTAL STONE SHALL BE ADDED UP TO THE SPECIFIED ELEVATION. SUPPLEMENTAL STONE IS PAID FOR AS "\_\_\_".

PROPOSED QUANTITIES			
NO.	DESCRIPTION	QTY	UNIT
1	SITE GRADING	1	LSUM
2	SIDEWALK, CONC, 4 INCH	300	SFT
3	LEDGE STONE ANCHOR WALLS	620	FFT
4	INSTREAM PLUNGE POOLS	5	EA
5	REMOVE, STOCKPILE, AND REINSTALL NATIVE ROCK	1	LSUM

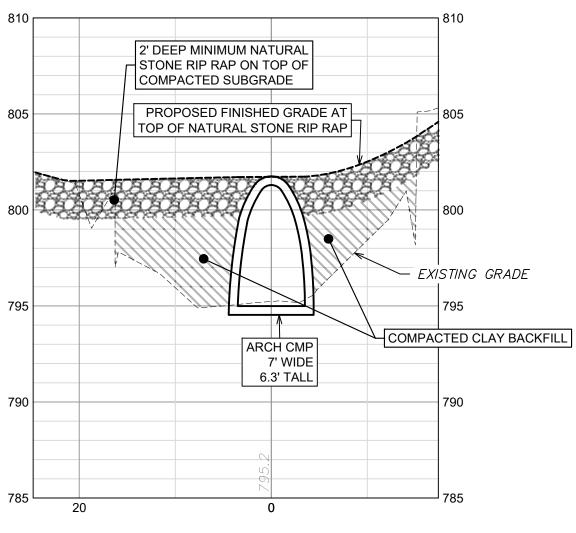


**CROSS SECTION AA** 1" = 5' VERT. 1" = 10' HORZ.



**CROSS SECTION BB** 

1" = 5' VERT. 1" = 10' HORZ.



**CROSS SECTION CC** 1" = 5' VERT. 1" = 10' HORZ.

NOTICE: ALL EXISTING UTILITIES SHOWN ON THIS TOPOGRAPHIC SURVEY HAVE BEEN TAKEN FROM VISUAL OBSERVATION AND RECORD MAPPING WHERE AVAILABLE. NO GUARANTEE IS MADE, OR SHOULD BE ASSUMED, AS TO THE COMPLETENESS OR ACCURACY OF THE UTILITIES SHOWN ON THIS DRAWING. PARTIES UTILIZING THIS INFORMATION SHALL FIELD VERIFY



CALL MISS DIG 72 HOURS (3 WORKING DAYS) **BEFORE YOU DIG** 1-800-482-7171 or **811** (TOLL FREE)

CONSULT 555 HULET DRI BLOOMFIELD H PHONE: ( FAX (1st. Floor FAX (2nd. Floor	
6/7/2024 1/23/2024	
	ADDITIONS AND/OR REVISIONS
CHECKED	NTM JVB JFB
	PROJECT LOCATION 10 HILL Y ORIVE
SI	NDOLPH DRAIN ERENITY POINT RIVER BANK TABILIZATION PROJECT
	SITE PLAN

**OAKLAND COUNTY WATER RESOURCES COMMISSIONER** 

WAYNE COUNTY DRAIN

COMMISSIONER

MICHIGAN DEPARTMENT OF

AGRICULTURE AND RURAL

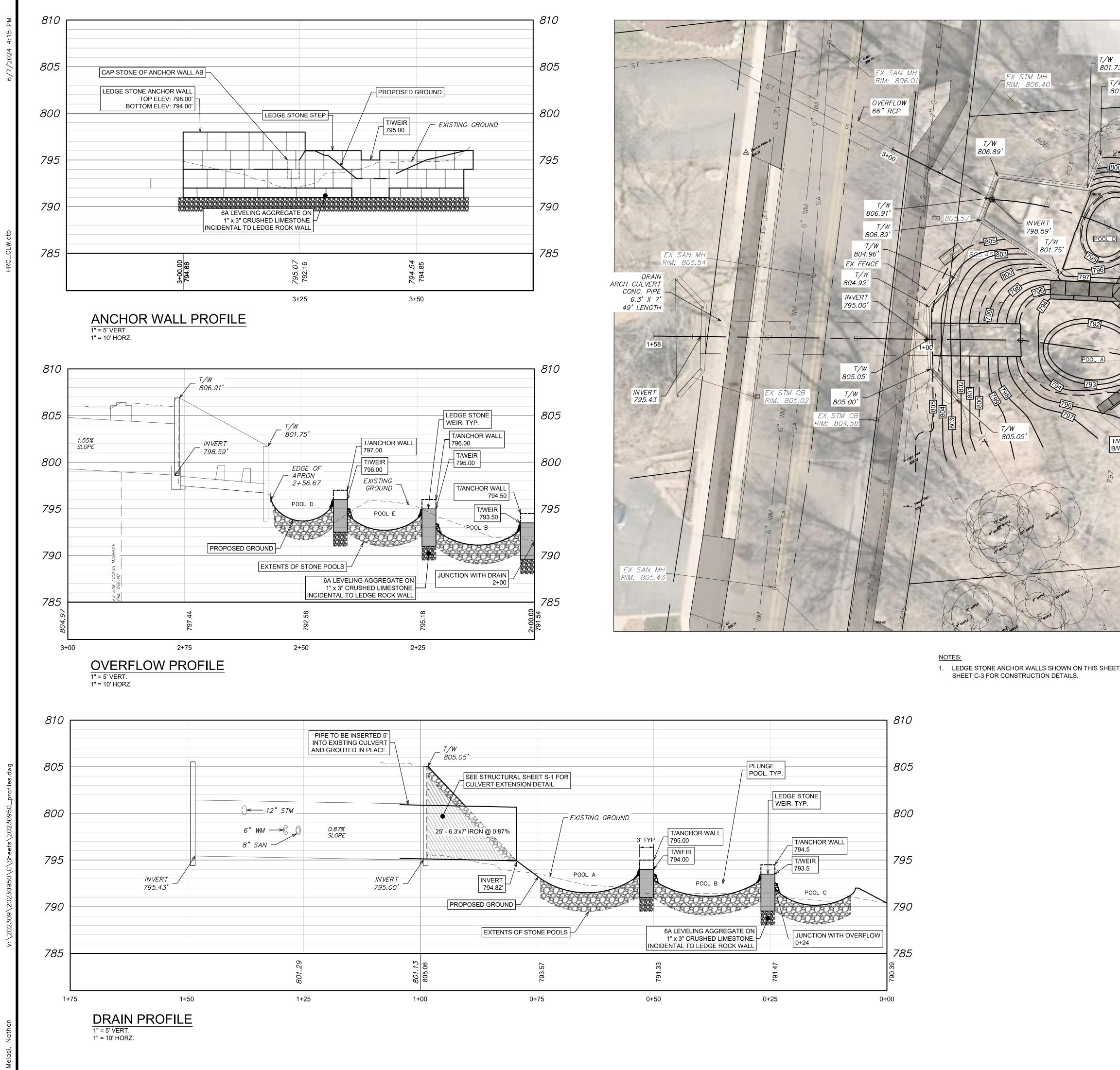
DEVELOPMENT

**CITY OF NOVI** 

**CITY OF NORTHVILLE** 

HRC JOB NO.	SCALE
20230950	1" = 10'
DATE	SHEET C C
June 2024	NO. <b>C-6</b>
C 2023 Hubbell, Roth	& Clark, Inc. All Rights Reserved

ORIGINAL PLOT SIZE: ARCH D (24.00 X 36.00 INCHES)



	Ν
,3,	
/W 01.78'	0 5 10 20
10	1" = 10'
798     T/W 797.00'     799       B/W 796.60'     798     T/W 79	6.00'
797 796 795	5.34' 797 796 795 795 794
POOL E T/W 797.00' T/W 797.00'	562 + 67% of votes
T/W 797.00' B/W 794.80' 793	T/W 794.50'
5.61 T/W 796.00' B/W 793.60' T/W 795.00'	B/W 793.15'
B/W 792.94' POOL B T/W 795.00' B/W 793.50'	792 T/W 794.50' B/W 791.40'
	POOL C 791 0+00
W 795.00' W 794.70'	
	794.50' 793.50' + 50% of Wolf"
EX BENCH ON CONCRETE SLAB	Edge of work
PROPOSED SHORELINE AT 791.00	
NEW RIVER BANK HERE ELEVATION TO BE AT LEAST 1' HI THAN THE OUTLET ELEVA	
T ARE REPRESENTATIVE ONLY. REFER TO	PART OF THE WALLED

NOTICE: ALL EXISTING UTILITIES SHOWN ON THIS TOPOGRAPHIC SURVEY HAVE BEEN TAKEN FROM VISUAL OBSERVATION AND RECORD MAPPING WHERE AVAILABLE. NO GUARANTEE IS MADE, OR SHOULD BE ASSUMED, AS TO THE COMPLETENESS OR ACCURACY OF THE UTILITIES SHOWN ON THIS DRAWING. PARTIES UTILIZING THIS INFORMATION SHALL FIELD VERIFY



CALL MISS DIG 72 HOURS (3 WORKING DAYS) **BEFORE YOU DIG** 1-800-482-7171 or **811** (TOLL FREE)

		DRIV
	SERENI RIVER STABIL	PH DRAIN FY POINT BANK Ization Ject
	PRO	FILES
HRC .	ов NO. <b>20230950</b>	scale 1" = 10'
DATE	June 2024	SHEET C-7

OAKLAND COUNTY WATER RESOURCES COMMISSIONER					
WAYNE COUNTY DRAIN COMMISSIONER					
MICHIGAN DEPARTMENT OF AGRICULTURE AND RURAL DEVELOPMENT					
CITY OF NOVI					
CITY OF NORTHVILLE					
HUBBELL, ROTH & CLARK, INC CONSULTING ENGINEERS SINCE 1915					
555 HULET DRIVE   P.O. BOX 824     BLOOMFIELD HILLS, MICH.   48303 - 0824     PHONE: (248) 454-6300   Image: 10th 10th 10th 10th 10th 10th 10th 10th					
FAX (1st. Floor): (248) 454-6312 FAX (2nd. Floor): (248) 454-6359 WEB SITE: www.hrcengr.com					
6/7/2024OWNER REVIEW1/23/2024OWNER REVIEWDATEADDITIONS AND/OR REVISIONS					
DESIGNED RJK DRAWN NTM CHECKED JVB					
APPROVED JFB					
NOR HVILLE 3					
PROJECT					
EDWARD C					
DRIVE					
RANDOLPH DRAIN SERENITY POINT					
SERENITY POINT RIVER BANK STABILIZATION					
PROJECT					
PROFILES					

**Trial Balance** 



Organization	Oakland County
Periods	FY2024 : Jun
Ledger	Actuals
Accounting Worktag	FND82906 Randolph St Drain Ch21
Book	Operating
Company Currency	USD
Translation Currency	USD
Run	06/17/2024 09:21 AM

#### **Consolidation Data**

Ledger Account	Beginning Balance	Debit Amount	Credit Amount	Ending Balance
100100:Cash - Operating	22,177.73	53.56	0.76	<mark>22,230.53</mark>
104100:Accrued Interest on Investment	0.00	0.00	0.00	0.00
126105:Due from Municipalities-AR Con	285.11	0.00	0.00	285.11
207100:Due to Municipalities	(5,905.32)	0.00	0.00	(5,905.32)
211100:Due to Primary Government	(10,611.75)	0.00	0.00	(10,611.75)
228100:Deposits Liability	(111.11)	0.00	0.00	(111.11)
230852:Accounts Payable	0.00	0.00	0.00	0.00
381350:FB Restricted Programs	(15,914.14)	0.00	0.00	(15,914.14)
655000:Investment Income	(121.72)	0.76	53.56	(174.52)
730000:Contractual Services	23.73	0.00	0.00	23.73
770000:Internal Support Expenditures	10,177.47	0.00	0.00	10,177.47
Total	0.00	54.32	54.32	0.00

**Other Business** 

Adjourn